

REGIONAL DISTRICT OF BULKLEY-NECHAKO

RURAL/AGRICULTURE COMMITTEE AGENDA Thursday, September 8, 2022

PAGE NO.	AGENDA- September 8, 2022	ACTION Approve
	Supplementary Agenda	Receive
	<u>MINUTES</u>	
2-5	Rural/Agriculture Committee Meeting Minutes - July 21, 2022	Approve
	RURAL REPORT	
6	Nellie Davis, Manager of Regional Economic Development – COVID Relief Funds	Receive
	DEVELOPMENT SERVICES	
	Crown Land Referral	
7-8	Rowan Nagel, GIS/Planning Technician Crown Land Referral No. 7410233 Electoral Area C	Recommendation
	Mine Referral	
9-26	Danielle Patterson, Senior Planner Notice of Work and Water Licence Referral 149316026-003 Electoral Area C	Recommendation
	SUPPLEMENTARY AGENDA	
	NEW BUSINESS	
	<u>ADJOURNMENT</u>	

REGIONAL DISTRICT OF BULKLEY-NECHAKO

RURAL/AGRICULTURE COMMITTEE MEETING

Thursday, July 21, 2022

PRESENT: Chair Mark Parker

Directors Mark Fisher

Tom Greenaway Clint Lambert

Chris Newell – via Zoom

Jerry Petersen

Michael Riis-Christianson

Gerry Thiessen – arrived at 10:30 a.m.

Staff Curtis Helgesen, Chief Administrative Officer

Cheryl Anderson, Director of Corporate Services

Megan D'Arcy, Agriculture Coordinator (West) - via Zoom

John Illes, Chief Financial Officer – via Zoom – arrived at 10:41 a.m.

Deborah Jones-Middleton, Director of Protective Services

Jason Llewellyn, Director of Planning

Wendy Wainwright, Deputy Director of Corporate Services

Others Shane Brienen, District of Houston – arrived at 10:21 a.m., left at 10:43

a.m.

Brian Edmonds, Superintendent, RCMP - via Zoom,

Ken Floyd, Inspector, Bronze Commander, CGL Deployment, RCMP

- via Zoom arrived at 10:21 a.m., left at 10:43 a.m.

Linda McGuire, Village of Granisle

Annette Morgan, Village of Telkwa - via Zoom

Bob Motion, District of Fort St. James

CALL TO ORDER Chair Parker called the meeting to order at 10:00 a.m.

AGENDA Moved by Director Lambert

Seconded by Director Greenaway

RDC.2022-7-1 "That the Rural/Agriculture Committee Agenda for July 21, 2022 be

approved."

(All/Directors/Majority) CARRIED UNANIMOUSLY

MINUTES

Rural/Agriculture Committee

Meeting Minutes
-June 16, 2022

Moved by Director Petersen

Seconded by Director Riis-Christianson

RDC.2022-7-2 "That the minutes of the Rural/Agriculture Committee meeting of

June 16, 2022 be approved."

(All/Directors/Majority) CARRIED UNANIMOUSLY

Rural/Agriculture Committee Minutes July 21, 2022 Page 2 of 4

DELEGATION

RCMP-Superintendent Brian Edmonds and Ken Floyd, Inspector, Bronze Commander, CGL Deployment RE: Update

Chair Parker welcomed Superintendent Brian Edmonds and Ken Floyd, Inspector, Bronze Commander, CGL Deployment, RCMP.

Inspector Floyd provided the following update regarding the Coastal GasLink (CGL) Deployment:

- February 17, 2022 Incident on the Morice Forest Service Road in the Houston area
 - Ongoing criminal investigation
 - \$8 million damage to property and cleanup of area
 - Active investigation.

Director Newell brought forward communication concerns regarding a lack of dialogue and spoke of developing a relationship between himself as Electoral Area Director and the RCMP and increasing communication. Inspector Floyd noted his willingness to contact Director Newell and establish expectations regarding communications.

Chair Parker suggested providing contact information for all Electoral Area Directors to the RCMP. Inspector Floyd indicated that procedures are in place to communicate with First Nations communities, Mayors and Councils and that the Regional District could also be included.

Inspector Floyd continued his update:

- August and Fall of 2022 increase CGL activity in respect to construction
 - Workers/supplies
- Security in regard to increased activity
 - RCMP working with industry
 - Industry has independent security that liaises with RCMP
 - Increased work in areas requires an escalation of care of workers
 - Enhance response times in the area to accommodate the risk
- Community Industry Support Office remains open
 - Staffed by RCMP
 - Patrols of the Morice and Marten Forest Service Road areas
 - Regular and routine patrols Satellite communication and cameras
 - Engagement with industry security personnel
 - More timely and robust police and security presence.

The following was discussed:

- Community support capacity and engagement
- Safety and accountability key through the region
- Where to refer concerns and issues
 - RCMP criminal offences
 - Victim Services
 - Elizabeth Fry Society
 - Community Youth Centres
 - Industry contacts
 - Inspector Floyd will provide industry contact information
- In the process of formalizing Houston Sergeant Mark Smaill promotion to Staff Sergeant of the Smithers RCMP detachment
- Corporal Ryan Fillmore, Operations NCO will oversee operations of the Houston RCMP detachment
- RCMP outreach varies community to community
- Fraser Lake Detachment has a good communication process with Chair Parker, Electoral Area D (Fraser Lake Rural)
- Strong community engagement at all levels an RCMP priority
- RCMP District Advisory Non-Commissioned Officers (NCOs) (DANCOs)
 - o 5 Districts from 100 Mile House to Atlin

Rural/Agriculture Committee Minutes July 21, 2022 Page 3 of 4

- 2 DANCOs within the RDBN
- Importance of communication with Electoral Area Directors
 - Building relationships with Detachment Commanders
- Consistent statistics and information to all municipalities and electoral areas
- Open invitation for Directors to contact Detachment Commanders to determine appropriate level of communication
- Human Trafficking in the North
 - Most complex and unique investigations numerous moving components
 - 90% younger female persons
 - Challenges regarding a willingness of victims to come forward to disclose information
 - o Priority for RCMP in B.C.
 - Provincial mandated task force
 - Requested that the public report any suspicious activity they have witnessed to the RCMP.

Chair Parker thanked Superintendent Edmonds and Floyd for attending the meeting.

RURAL REPORTS

Grant in Aid Update Moved by Director Lambert

Seconded by Director Riis-Christianson

RDC.2022-7-3 "That the Committee receive the Manager of Regional Economic

Development's Grant in Aid Update memorandum."

(All/Directors/Majority) CARRIED UNANIMOUSLY

DEVELOPMENT SERVICES

Mine Referral

Notice of Work File No. 1641067-2022-01 Electoral Area "C" Moved by Director Greenaway Seconded by Director Petersen

RDC.2022-7-4 "That the Comment Sheet regarding Notice of Work No. 1641067-2022-

01 be provided to the Ministry of Energy, Mines and Low Carbon

Innovation."

(All/Directors/Majority) CARRIED UNANIMOUSLY

Notice of Work File No. 1300257-2022

Electoral Area "C"

Moved by Director Greenaway Seconded by Director Petersen

RDC.2022-7-5 "That the Comment Sheet regarding Notice of Work No. 1300257-2022

be provided to the Ministry of Energy, Mines and Low Carbon

Innovation."

(All/Directors/Majority) CARRIED UNANIMOUSLY

Rural/Agriculture Committee Minutes July 21, 2022 Page 4 of 4

ADJOURNMENT	Moved by Director Lambert Seconded by Director Fisher		
RDC.2022-7-6	"That the meeting be adjourned at 10:44 a.m."		
	(All/Directors/Majority)	CARRIED UNANIMOUSLY	
Mark Parker, Chair		Wendy Wainwright, Deputy Director of Corporate Services	



Regional District of Bulkley-Nechako Rural/Agriculture Committee

To: Chair and Committee

From: Nellie Davis, Manager of Regional Economic Development

Date: September 8, 2022

Subject: COVID Relief Funds (updated: Correct Totals)

RECOMMENDATION:

(all/directors/majority)

That the Committee recommend that the Board approve the following applications for COVID-19 Relief Funds.

BACKGROUND

Area F (Vanderhoof Rural)				
Nechako Valley Search and Rescue	PPE	\$12,623		

The following table shows the amount of COVID-19 Relief Funds remaining, including requests on this memo.

Electoral Area	Starting Balance	Funding Allocated	Funds Remaining
Electoral Area A	\$110,032	\$89,470	\$20,562
Electoral Area B	40,571	38,171	2,400
Electoral Area C	29,622	21,025	8,598
Electoral Area D	30,816	30,816	0
Electoral Area E	33,349	25,337	8,012
Electoral Area F	76,725	67,627	9,097
Electoral Area G	18,904	12,551	6,353
Total	\$340,019	\$284,997	\$55,022

The remaining balances will be fully allocated at the September 22nd Board meeting. Staff will reach out to Rural Directors with remaining balances and bring a recommendation on the 22nd.

Regional District of Bulkley-Nechako Rural/Agriculture Committee

To: Chair and Committee

From: Rowan Nagel, GIS Technician

Date: September 8, 2022

Subject: Crown Land Application Referral No. 7410233

RECOMMENDATION:

(all/directors/majority)

That the attached comment sheet be provided to the Province as the Regional District's comments on Crown Land Application No. 7410233.

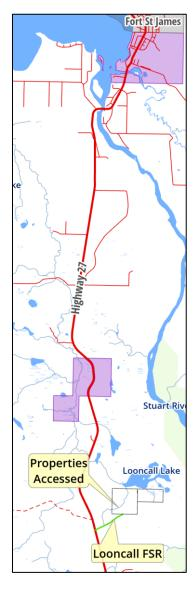
BACKGROUND

The Looncall Forest Service Road is the only access for a pair of private properties near Looncall Lake, located approximately 15 kilometers south of Fort. St. James. However, as it is no longer necessary for resource extraction, the road has been deactivated by the Ministry of Forests.

The applicant is requesting a License of Occupation to allow them to use and maintain the road for access. The road will remain publicly accessible as the License of Occupation does not provide exclusive usage rights to the applicant.

ATTACHMENT

Comment Sheet





O Regional District of Bulkley-Nechako

Comment Sheet of License of Occupation Application No. 7410233

Agent/Applicant: TBT Enterprises

Electoral Area:

Existing Land Use: Deactivated Resource Road

Zoning: Rural Resource (RR1)

OCP Designation: Agriculture (Ag) and Resource (RE)

Proposed Use Comply with Zoning: N/A

If not, why?

Agricultural Land Reserve Status: Partially within the ALR

Access: Highway 27

Within a Building Inspection Area: No

Within a RDBN Fire Protection Area: No

Other comments:The applicant should contact the ALC to

determine whether or not a

Transportation, Utility, and Recreation

Application is required.



Regional District of Bulkley-Nechako Rural/Agriculture Committee

To: Chair and Committee

From: Danielle Patterson, Senior Planner

Date: September 8, 2022

Subject: Notice of Work and Water License Referral No. 149316026-003

RECOMMENDATION

(all/directors/majority)

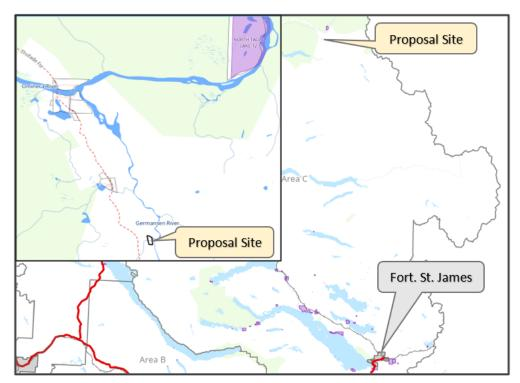
That the attached comment sheet be provided to the Ministry of Energy, Mines and Low Carbon Innovation as the Regional District's comments on Notice of Work and Water License Referral No. 149316026-003.

DISCUSSION

The Regional District has received a combined *Mines Act* Notice of Work Permit and a *Water Sustainability Act* water license referral for new placer mine operation. The placer mine would utilize water from Germansen River. The site is approximately 4 km from North Tacla Lake 12 Reserve and 202 km north of the District of Fort St James. The proposed site is near

Germansen Landing and about 1.5 km from the nearest residence.

The mine permit request is for a two-phase placer mine operating over a four-year period. This includes disturbing 0.97 ha (2.4 ac) of land, including the excavation of a 200 m (656 ft) access road, cutting 50 m³ (65 yd³) of timber, and the construction of a temporary settling pond, which would move through the site as each phase of excavation is completed. The applicant proposes to



reclaim Phase 1 before beginning Phase 2.

The water license request is to use a 1.5-inch pipe to access water supply from Germansen River for charging the settling pond for the mine operations between May and October of each year.

ATTACHMENTS

- Comment Sheet
- Applications



Regional District of Bulkley-Nechako

Comment Sheet on Notice of Work and Water License Referral No. 149316026 – 003

Electoral Area: C

Agent/Applicant: Mike Simpson

Existing Land Use: Forested / Reclaimed Lands

Zoning: None

Official Community Plan Designation: None

Proposed Use Comply with Zoning: Not applicable

If not, why? Not applicable

Agricultural Land Reserve: Not within the ALR

Access Highway: Thutade Forest Service Road via Hat Lake FSR

Building Inspection: Outside the building inspection area

Fire Protection: Outside the rural fire protection area

Other comments: The RDBN recommends that the Province

provide an opportunity for area residents to

comment on the proposed mine.



Notice of Work (No. 1642103-2022-01)

Tracking Number: 100390332 Last Updated Date UTC: 2022-08-17 Exported Date UTC: 2022-08-17 22:02

Applicant Information

If approved, will the authorization be issued to an Individual or Company/Organization?

Individual

Relationship to Individual or Company/Organization?

Agent

Application Information

Type of Notice of Work:

Placer Operations

Is this a New Permit or an Amendment to an existing permit for this property?

New Permit

Mine Number:

1642103

One Year, Multi-Year or Multi-Year Area-Based Permit

Type of permit to apply for:

What is the life of mine?

Multi-Year Permit

4 years

Mine Information

Name of Property:

Germansen

Tenure Number(s):

541603

Crown Grant / District Lot Number:

N/A

Directions to Site from nearest municipality:

Access: From the Crossing on the Omineca River at Germansen Landing, travle south on the Thutade FSR for 2.8 km. Turn left and proceed for 475m, turning right onto spur road and proceed south for 800m to tenure.

Geographic Coordinates of Mine: Latitude: 55.7570760 Longitude:-124.6720500

Maximum Annual Tonnage Extracted:



40000.00 tonnes

First Aid

Proposed First Aid equipment on site:

Level II First aid Kit with stretcher and EPI pen

Level of First Aid Certificate held by attendant:

Occupational First Aid Level 1

Description of Work Program

Sufficient details of your work program to enable a good understanding of the types and scope of the activities that will be conducted:

See Attached Mining Plan

Time of Proposed Activities

Proposed Start Date:

_

Proposed Authorization End Date:

Access

Access presently gated?

No

Present State of Land

Present condition of the land:

This tenure has had extensive historic mining, and recent mining to the south of it. There is a new section of road that was built.

Type of vegetation:

Spruce, Pine, some aspen,

Physiography:

See Figure 2 for elevations, 825 to 925m

Current means of access:

Existing trails

Old Equipment:

Old mining equipment on tenure

Recreational trail/use:

N/A



Access to Tenure

Do you need to build a road, create stream crossings or other surface disturbance that will not be on your tenure?

No

Land Ownership

Application in a community watershed?

No

Proposed activities on private land?

Nο

Proposed activities on crown land?

-

Are any of the proposed activities in a park under an Act of British Columbia or of Canada or in an area of land established as a Provincial Heritage property under Section 23 of the Heritage Conservation Act?

No

Cultural Heritage Resources

Are you aware of any protected archaeological sites that may be affected by the proposed project?

First Nations Engagement

Have you shared information and engaged with First Nations in the area of the proposed activity?

Access Roads, Trails, Helipads, Air Strips, Boat Ramps

Activities

Activity	Number of sites	Length (km)	Disturbed Area (ha)	Timber volume (m³)
Excavated Trail - New		0.20	0.07000	0.00



Bridges, Culverts, and Crossings

Are you proposing any bridges, culverts, and crossings?

Yes

Describe the changes and reference the locations needed on the map later:

Culvert at 10-395095E 6180072N, this is the same location as the previous culvert that was pulled when the road was deactivated.

Reclamation Program

Proposed reclamation and timing for this specific activity:

At completion of testing, all access trails will be re-contoured as necessary, water bars installed if necessary, and then seeded with an area specific erosion control mixture. Any downed trees will be bucked and scattered.

Estimated Cost of reclamation activities described above:

\$1,000.00

Placer Operations

Is this an application for Underground Placer Operations?

Nο

Is this an application for Hand Operations?

No

Activities

Activity	Quantity	Width (m)	Length (m)	Disturbed Area (ha)	Timber Volume (m³)
Mining Areas	2.00	45.00	100.00	0.90000	50.00

Proposed Production:

_ _

Total Planned Reclamation Area


Total area of planned reclamation this year:

0.45 ha

Changes in and about a Stream

Are you proposing a stream diversion into a different channel?

No



Reclamation Program

Proposed reclamation and timing for this specific activity:

Progressive reclamation will be practiced. We are planning on mining phase one and completely reclaim it before moving on to phase 2. Any topsoil encountered will be stockpiled for reclamation. As mining progresses, the tailings will be returned to the excavation. At completion of mining, the excavated area will be filled, leveled and re-contoured as necessary, and the stockpiled topsoil will be spread over the disturbed area and then seeded with an area specific erosion control mixture.

Estimated Cost of reclamation activities described above:

\$7,500.00

Water Supply

Source	Activity	Water Use	Pump Size (in)	Intake Location	Estimate Rate
Germansen River	Mining - Placer	Provide make up water	1.50	See Figure 4	0.0200000 m³/s

Equipment

Quantity	Description	Capacity
1	Excavator	300 Series
1	Washplant	25 yd/hr
1	Loader	4 yd bucket
2	Pump	1.5, 6"

Other Information

Is there any other information you would like us to know?

Summary of Reclamation

Total merchantable timber volume (m³):

50.00



Activity	Total Affected Area (ha)	Estimated Cost of Reclamation
Access Roads, Trails, Helipads, Airstrips, Boat Ramps	0.07000	\$1,000.00
Placer Operations	0.90000	\$7,500.00

Unreclaimed disturbance from previous year (ha): 0
Disturbance planned for reclamation this year (ha): 0

Mining Plan for PC 541603

This is a four year application to mine two areas on PC 541603. This area has had historic mining activity from the late 1800's into recent times. There is an existing reclaimed trail through the two new proposed mining areas. An area to the south has been mined and reclaimed under a different permit and operator. They do not have any use for the existing reclaimed trail.

We are proposing mining 0.9 ha split into two areas. We are proposing starting on Phase 1 with an area of 0.34 ha. Phase 1 will be mined, and then fully reclaimed before moving onto Phase 2. All topsoil will be stripped, stockpiled, and used for reclamation. The existing mine pit will work as a settling pond, and will move along as the mine pit is filled and new area excavated. Progressing re-contouring will be practiced though out the mining process. We will be able to retain all the wash water as the pit moves through the proposed mining area. The wash plant will also be moved along as mining progresses. At completion of testing, the excavation will be filled, leveled and re-contoured as necessary and the stockpiled topsoil will be spread over the disturbed area and then possibly seeded with an area specific erosion control mixture. Water will be pumped from Germansen River under a water licence that will be applied for.

We are proposing opening 200m of the reclaimed trail to access our two sites. We will need to install a culvert in the S-6 that crosses this access trail in between the two proposed mining areas. The culvert will be removed at the end of the mining activity.

There will be no camp. Water will be pumped with an 1.5" pump in the Germansen River for charging and topping up the settling pond. A 6" pump will be used to recycle water from the settling pond to the wash plant.

FIGURE 1 ACCESS MAP

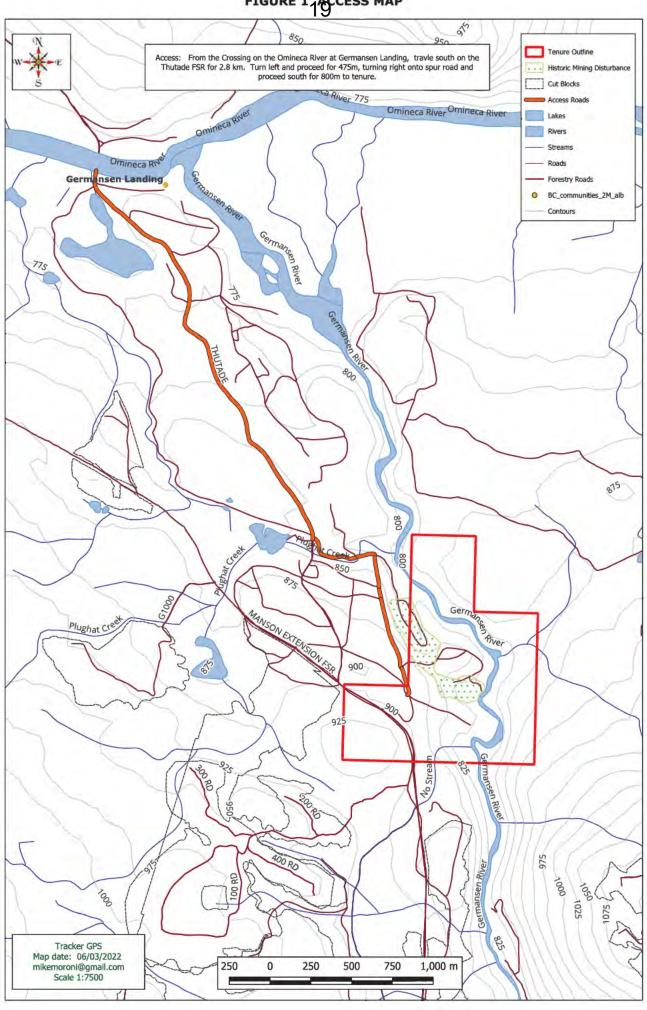


FIGURE 2 TENURE OUT THE AND TOPOGRAPHY Tenure Outline Historic Mining Disturbance Cut Blocks Forestry Roads Placer Titles Tracker GPS Map date: 06/03/2022 mikemoroni@gmail.com Scale 1:7500 400 m



Water Licence Application

Tracking Number: 100393688

Applicant Information

If approved, will the authorization be issued to an Individual or Company/Organization?

Individual

Are you the Individual this application

No

will be issued to?

What is your relationship to the individual?

Agent

APPLICANT CONTACT INFORMATION

Applicant is an Individual or an Organization to whom this authorization will be issued, if approved

Matt Simpson Name: Phone:

Daytime Phone:

Fax: Email:

Mailing Address:

AGENT INFORMATION

Please enter the contact information of the Individual/Organization who is acting on behalf of the applicant.

MORONI, LOUIS M Name:

Doing Business As: Tracker GPS Survey and Mapping Ltd

Phone: Fax: **Email:** BC0605709

BC Incorporation Number:

Extra Provincial Inc. No:

Society Number:

GST Registration Number:

Contact Name: Mailing Address:

Yes (Simpson Authorization.pdf) Letter(s) Attached:

CORRESPONDENCE E-MAIL ADDRESS

It is recommended to provide your correspondence email in this section.

Email:

Contact Name: Mike Moroni

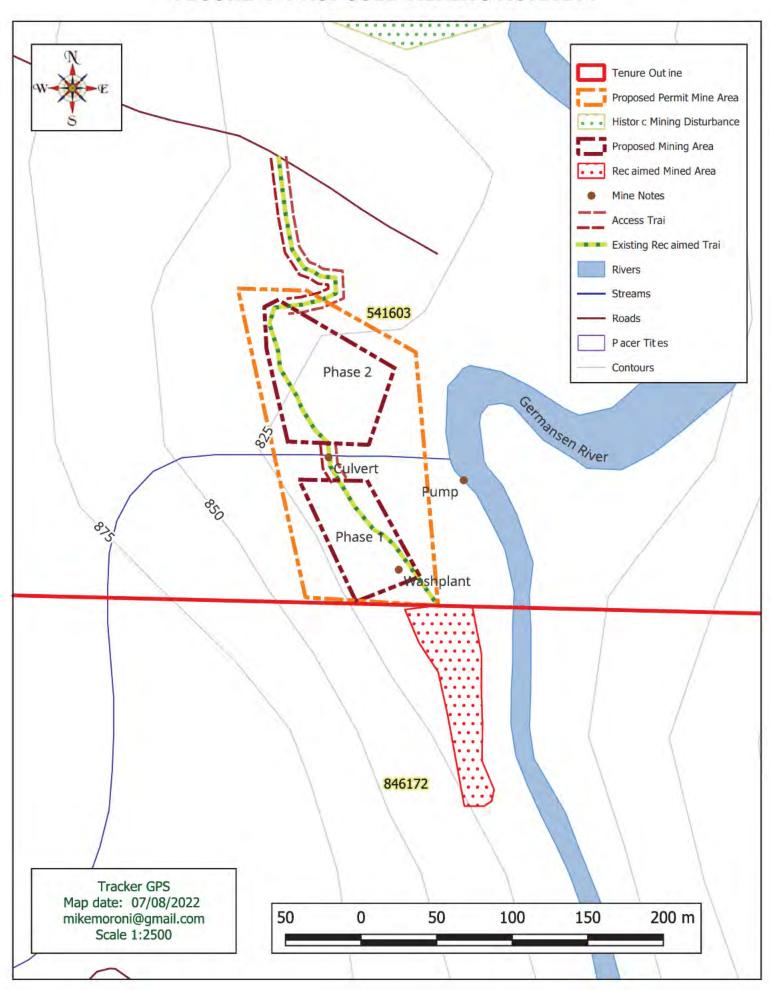
ELIGIBILITY

If you answer yes to any ONE of the following questions, you are eligible to apply for a water licence.

Answer Warning

- Are you the owner of land or a mine in British Columbia where the water will be used?
- Yes
- Are you entitled to possession of land or a mine in British Columbia where the water will be used?
- Do you have a substantial interest in the land, mine, or an undertaking in British Columbia where the water will be used?
- Are you a holder of a certificate of public convenience and necessity issued under the Public Utilities Act, the Utilities Commission Act or the Water Utility Act?

FIGURE 4 PROPOSED MINING ACTIVITY



- Are you a municipality, regional district, improvement district, development district or water users' community?
- Are you representing the government of British Columbia or Canada?
- Are you representing a commission, board or person having charge of the administration of Crown land or a mine or an undertaking on Crown land, administered by British Columbia or Canada or controlled by a ministry, department, branch or other subdivision of the government of British Columbia or Canada?
- Are you representing the Greater Vancouver Water District or any other water district incorporated by an Act?
- Are you representing the British Columbia Hydro and Power Authority?
- -Are you applying as an agent on behalf of an eligible applicant as described above?

TECHNICAL INFORMATION

GOVERNMENT AND FIRST NATION FEE EXEMPTION REQUEST

Do you belong to, are you applying on behalf of, or are you:

- A provincial government ministry
- The Government of Canada
- A First Nation for water use on reserve land
- A person applying to use water on Treaty Lands
- A Nisga'a citizen
- An entity applying to use water from the Nisga'a Water Reservation?

No

WATER DIVERSION

Do you currently hold a valid Water Licence? No

plied for: Surface water

Select the source of the new water diversion being applied for:

PURPOSES OF WATER USE

Please select the purpose for which the diverted water will be used. Please note that the purpose you indicate may be changed during the application review process to better reflect the use of the water, in which case you will be notified of the change. For definitions of Water Use Purpose, click here.

NOTE: A water licence is not required for groundwater that is used for a domestic purpose. Domestic groundwater users have deemed rights for domestic use of up to 2000 litres per day under the Water Sustainability Act and it is therefore not possible to submit an application for a licence.

Purpose	Quantity	Use of Water	Comments	Fee
Mining - Placer	0.00106 m3/sec -	May to October		\$500.00
	Max: .0145 m3/sec			

Total: \$500.00

WORKS

Works are the physical equipment used to move the water from its source to where it will be used. For example, works can include a screened intake, pump, pipeline, irrigation system, dugout, storage structure etc. Scroll down the list provided to see all the options available for selection. For a formal definition of "works", refer to Section 1(1) of the Water Sustainability Act.

NOTE: For works not on the list, please describe them in the box below. Hover over the works list to see a quick definition of the work.

Works	Status
Pipe	Not Constructed
Pump	Not Constructed
Screened Intake	Not Constructed

Please provide details about the works selected above, and your water system:

A 1.5" pump will be used to supply water for charging the settling pond and then make up water. 1.5" layflat hose will be used, intake will be screened to DFO Standards.

The mine pit will work as a temporary settling pond and will be typically 30x10x3m in size. This will move along thru the mining area as the excavation progresses. A 6" pump will be used to recycle water from the pit to the washplant. Settling pond water will be retained as it moves thru the mining area.

SOURCE OF WATER FOR APPLICATION

SURFACE WATER SOURCES

Source	Flows into	Width	Depth
Germansen River	Omineca River	15.00000	2.00000
Describe the location of the proposed point of diversion or		Flat area along the bench above the river,	
storage on stream:		Pump at 55.7548388,-124.6701261	

Landmark references:

JOINT WORKS

Are your works connected to the works of another person or group of persons?

If you share or are connected to another person's works, it is recommended that a Joint Works Agreement-outlining each party's role and responsibilities-be completed and uploaded

Do you share or are you connected to another person's works? No

PERMIT OVER CROWN LAND

For any works that cross or otherwise affect (e.g. flood) Crown land, you will require permission. A Permit Over Crown Land (PCL) means an authority issued under the Water Sustainability Act which allows you to construct, maintain, or operate works on Crown land or to flood Crown land.

Please answer the following questions to determine whether an authorization to occupy Crown Land will be required with your Water application. If a Permit Over Crown land is required, the applicable fee, if any, will be automatically calculated and added to your application.

You should indicate 'Yes' to the following question if any of the following circumstances apply to your application:

- any of your works will be located on or crossing Crown land
 - your well is or will be located on Crown Land
 - you are proposing to flood Crown Land

Do any of the above apply to your application?

Yes

For certain activities or works a Land Act tenure is required. You should indicate 'Yes' to the following question if any one of the following conditions apply to the proposed use of Crown land:

- the purpose for the use of water is either 'Power Commercial' or 'Power General' based on the Water Use Purpose definitions;
- any of the works are consider major works (meaning for conveyance of 0.01 m3/s or more, for waterworks purpose or industrial purpose);
 - your works include a dam higher than 9 metres or storage greater than 1,000,000 m3; or
 - your works include a permanent access road, a power house, or transmission lines.

Do any of the above conditions apply to your application?

No

Do have an existing Crown Land Tenure, Permit over Crown Land or Mines Lease that covers the affected Crown Land? Please provide your Tenure file number or any other information about your existing permission:

Yes

NOW application 100390332, Placer Claim 541603

ADDITIONAL QUESTIONS

In many cases you might require other authorizations or permits in order to complete your project. In order to make that determination and point you in the right direction, please answer the questions below. More information can also be found on the Government Water website. In addition, your application may be referred to other agencies for comments.

Are you planning to cut timber on Crown Land? No

Are you planning to use an open fire to burn timber or other No materials?

Are you supplying potable water to consumers? No

Are you planning to undertake mineral exploration?

If you are planning to undertake mineral exploration it may be necessary to submit an application for a Notice of Work.

Do you need to construct a road to the dam (if there are no existing roads)?

No

Yes

Do you want to construct works within an existing forest road right-of-way on Crown land?

No

Do you want to transport heavy equipment or materials on an existing forest road?

No

Do you want to use the water for livestock watering on Crown land?

No

No

Does any work occur within the public road allowance or has to cross a public road?

LOCATION INFORMATION

LAND DETAILS

List all parcels of land where the water will be used. Click "Add Land Information" button to add each parcel of land.

Description

Provincial Crown Land

Mineral Tenure Number: PC 541603 Other Permits: NOW application 100390332

DRAWINGS

A Drawing to Scale is required that meets the Application Drawing Standards. Choose one of the options below to submit the required map/drawing.

Additionally, it is recommended that you provide a topographical map showing the general location of the property where the water is proposed to be used and the works constructed in relation to nearby communities, highways, railways and other water sources.

(this additional map will not be necessary if your Drawing to Scale is provided using the Geomark Service or a spatial file such as .KML or .KMZ)

☑ I have map(s) saved to my computer and wish to provide these with my application

MAP FILES

Do you have a PDF or image file of a drawn map? You can upload it here.

Description	Filename
Figure 1 Access Map	Figure 1 Access Map.pdf
Figure 2 Tenure Outline and Topography	Figure 2 Tenure Outline an